Minimal (Phase1)

Crisis (Phase3)

Stressed (Phase2)

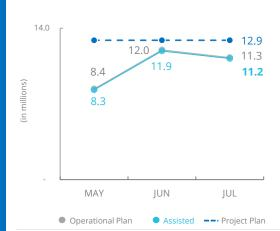
Emergency (Phase 4)

Country Office


Field Office

# Yemen


# **PEOPLE ASSISTED\*** General Food Assistance (GFA)



# **OPERATIONAL PROFILE** By Activity (July)

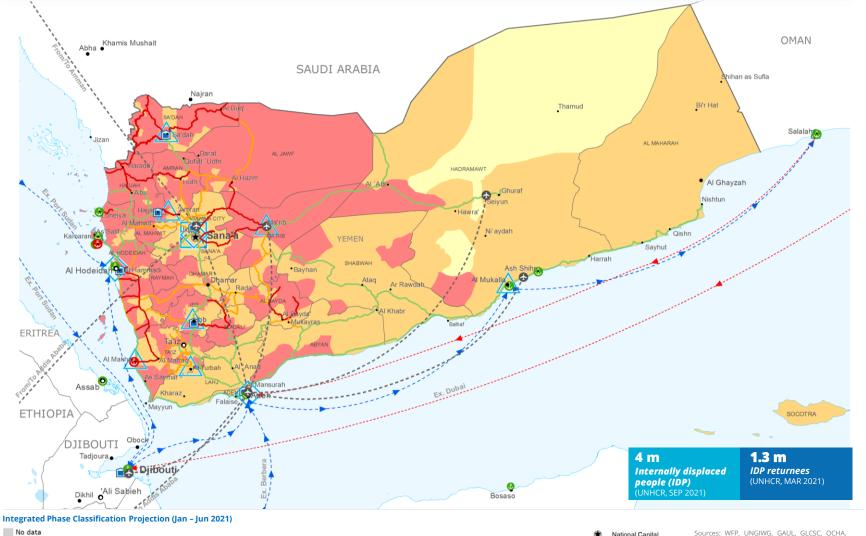


# **PEOPLE IN NEED**



<sup>2</sup>IPC (Jan - Jun 2021); <sup>3</sup>IPC Acute Malnutrition Analysis (January 2020 – March 2021)

\*Of the 12.9 million people targeted for food assistance under the Yemen ICSP, recently received funding has allowed WFP to scale up assistance to target 10 million people living in the most food insecure areas of the country with monthly assistance as of June 2021. The remaining 2.9 million people are receiving assistance on an alternate basis (assistance provided every other month to 1.1 million and 1.8 million people, respectively) owing to resource constraints, as advocacy efforts continue.



Road Open

Road with

Road Closed

Sources: WFP, UNGIWG, GAUL, GLCSC, OCHA,

of material in the map(s) do not imply the expression of any opinion on the part of WFP concerning the legal or constitutional status of any country, territory, city or sea, or concerning the delimitation of its frontiers or boundaries. © World Food Programme 2021.

### **FUNDING**

Yemen Interim Country Strategic Plan (ICSP)

September 2021 – February 2022

us\$**589.7 m** 

**Net funding requirements** 

#### **2021 LEVEL 3 RESPONSE**

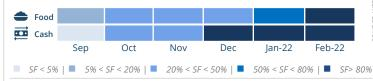
Requirements: US\$1.91 bn Confirmed Contributions: US\$1.16 bn

# **AVERAGE MONTHLY FUNDING REQUIREMENTS**

(6 Months - US\$)



**EXPECTED SHORTFALLS (SF)** 



### WFP-LED AND SUPPORTED CLUSTERS

**FOOD SECURITY AND AGRICULTURE** 



Required US\$ US\$ 957.3 m 1.7 bn

53.1 m

**EMERGENCY** TELECOM.



3.3 m

**LOGISTICS** 



17.9 m

## **UN HUMANITARIAN AIR SERVICES (UNHAS)**





WFP LEVEL 3 EMERGENGY SINCE 03 JULY 2015



**SITUATION REPORT and COUNTRY BRIEF** 

Famine (Phase5) duced by WFP Operations Centre (OPSCEN) jointly with Country Office and Regional Bureau of the Middle East And Northern Africa. This dashboard is based on best available information at the time of production. Future updates may vary as new information becomes available

Port Operationa

Port with

UNHAS Connection

Supply Route Open

UNHAS Route