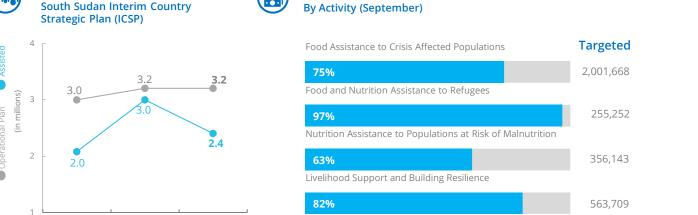
# **South Sudan**





**OPERATIONAL PROFILE** 



By Sex

**57%** 

43%

#### **FUNDING**

South Sudan Interim Country Strategic Plan (ICSP)

November 2021 - April 2022

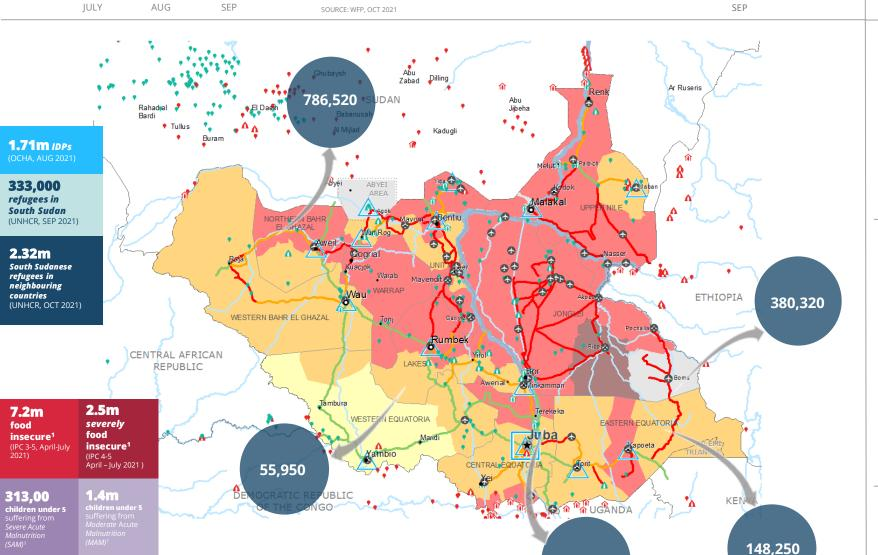
## US\$ 568.3m

**Net funding requirements** 

## **2021 LEVEL 3 RESPONSE**

79%

Requirements: US\$919.1m Contributions: US\$725.3m



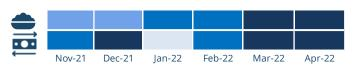
## **AVERAGE MONTHLY FUNDING REQUIREMENTS**

(6 Months US\$)

111.9m

**≖** 10.5m

### **EXPECTED SHORTFALLS**



■ SF < 5% | ■ 5% < SF < 20% | ■ 20% < SF < 50% | ■ 50% < SF < 80% | ■ SF> 80%

## WFP-LED AND SUPPORTED CLUSTERS









204.8m 64.1m

Required (US\$)

644.2m

**LOGISTICS** 



88.7m 37.7m

## **UN HUMANITARIAN AIR SERVICES (UNHAS)**





WFP LEVEL 3 EMERGENCY SINCE 23 December 2013

**SITUATION REPORT and COUNTRY BRIEF** 

**SAVING** LIVES CHANGING

LIVES

<sup>1</sup> IPC, December 2020 (April -July 2021 projection)

♠ IDP Camp Crisis (Phase3) Sub Office Minimal (Phase1) Emergency (Phase 4) 🛆 Field Office UNHAS Connection Stressed (Phase2) Famine (Phase5)

♠ Refugee Camp Refugee Center

Small town

The designations employed and the presentation of material in the map(s) do not imply the expression of any opinion on the part of WFP concerning the legal or constitutional status of any country, territory, city or sea, or concerning the delimitation of its frontiers or boundaries.

Sources: WFP, UNGIWG, GAUL, GLCSC, OCHA, UNHCR. Access Constraints Map, October 2021.

© World Food Programme 2021

943,990