Food Insecurity(2020)

People in Need of Food A

859 - 5.000

5,001 - 10,000

25.001 - 35.000

35,001 - 77,700

10,001 - 25,000

School Feeding

Rapid Response Mechanism

General Food Distribution

Migration Route





OPERATIONAL PROFILE (By Activity)

School Feeding

47%

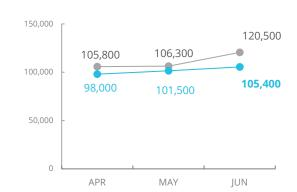
Country Office

Support Office

Staging Area

UN Hub

OPERATIONAL UPDATES (By Activity)

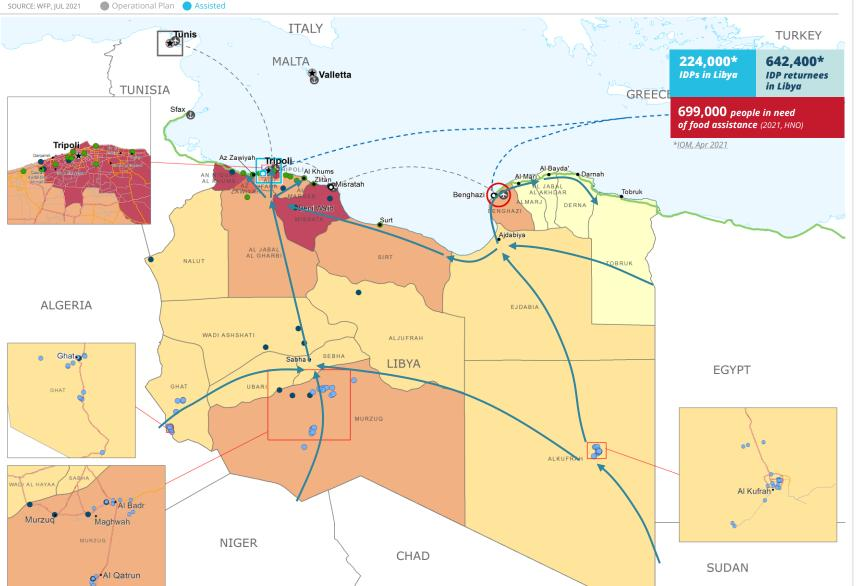


General Food Assistance (In-kind) 91% General Food Assistance (E-Voucher) 85% Ready to Eat Rations 76% Food Assistance for Training (FFT) 81%

WFP provided ready-to-eat to around 10,000 migrants, refugees and asylum-seekers in seven locations including some 200 urgent cases newly released from detention.

Preparations are ongoing to scale-up FFT activities in all regions

The school feeding programme reached some 1,000 school children at four non-education schools in Sebha under the Education Cannot Wait fund.



National Capital

Intermediate Town

Major Town

FUNDING Interim Country Strategic Plan (ICSP)

August 2021 - January 2022


us\$11.6m

Net funding requirements

AVERAGE MONTHLY FUNDING REQUIREMENTS (6 Months -US\$)

2.88m

EXPECTED SHORTFALLS



WFP-LED AND SUPPORTED SECTORS

FOOD SECURITY



Received Required US\$ 15.0m 25.0m

"I" EMERGENCY TELECOM.



0.16m 0.9m

→ UN HUMANITARIAN AIR SERVICES (UNHAS)

Organizations **Passengers** 30 223



Received Required US\$ US\$ 0.0m 5.9m

WFP LEVEL 2 EMERGENCY since 26 NOVEMBER 2014



Situation Report and Country Brief

Gender and Age Marker =3

Airport Province Boundary

Data Sources: WFP, UNGIWG, GAUL, GLCSC, OCHA, MSNA/HNO

The designations employed and the presentation of material in the map(s) not imply the expression of any opinion on the part of WFP concerning the legal or constitutional status of any country, territory,

city or sea, or concerning the delimitation of its frontiers or boundaries.

©World Food Programme 2020

Road Supply Route

Sea Supply Route

International boundary

--- UNHAS Route